

## 2021 ENVIRONMENTAL MONITORING RESULTS

#### **AIR QUALITY - NOVEMBER**

Published Date: 12 January 2022

Premises: Sunrise Project Wilmatha Road Fifield, NSW, 2875

Environment Protection Licence #21146



#### **Dust Deposition**

#### **Monitoring Points:**

- DG1- North West Corner of Mining Lease 1770
- DG2- Northern boundary of Mining Lease 1770
- DG3- Company Owned Residence South of Mining Lease 1770
- DG4- Adjacent the Accommodation Camp South West of Mining Lease 1770

|                |                    | Results    |            | Insoluble Solids (g/m2/mth) |      |      |     |
|----------------|--------------------|------------|------------|-----------------------------|------|------|-----|
| Month          | Sample Period      | Received   | Published  | DG1                         | DG2  | DG3  | DG4 |
| January        | 1/1/21 - 1/2/21    | 12/2/21    | 4/3/21     | 3.4                         | 1.0  | 1.3  | 5.3 |
| February       | 1/2/21 - 1/3/21    | 15/3/21    | 24/3/21    | 1.7                         | 1.7  | 1.3  | 1.6 |
| March          | 1/3/21 - 1/4/21    | 15/4/21    | 20/4/21    | 0.7                         | 0.7  | 1.0  | 2.3 |
| April          | 1/4/21 - 30/4/21   | 13/5/21    | 28/5/21    | 0.5                         | 0.3  | 0.2  | 3.4 |
| Мау            | 30/4/21 - 1/6/21   | 10/6/21    | 23/05/21   | 1.6                         | 0.3  | 0.6  | 0.4 |
| June           | 1/6/21 – 1/7/21    | 15/7/21    | 21/07/21   | 0.4                         | 0.6  | 6.7  | 0.2 |
| July           | 1/7/21 – 2/8/21    | 16/8/21    | 18/08/21   | 0.6                         | 0.7  | 0.8  | 0.4 |
| August         | 2/8/21 - 31/08/21  | 15/09/21   | 23/09/21   | 1.2                         | 0.6  | 0.5  | 0.6 |
| September      | 31/8/21 - 1/10/21  | 19/10/21   | 28/10/21   | 1.5                         | 1.6  | 5.7  | 0.8 |
| October        | 1/10/21 - 1/11/21  | 12/11/21   | 22/11/21   | 1.4                         | 1.0  | 21   | 1.0 |
| November       | 1/11/21 – 30/11/21 | 21/12/2021 | 12/01/2022 | 4.1                         | 1.7  | 1.6  | 3.5 |
| December       |                    |            |            |                             |      |      |     |
| Average (Mean) |                    |            | 1.55       | 0.93                        | 3.70 | 1.77 |     |
|                |                    |            | Median     | 1.4                         | 0.7  | 1.3  | 1   |
|                |                    |            | Maximum    | 4.1                         | 1.7  | 21   | 5.3 |

Figure 1. Dust Deposition over the last 12 months with guideline criteria

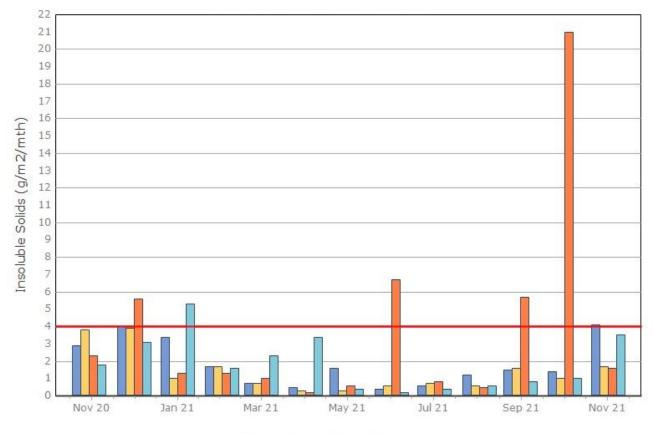
Minimum

0.4

0.3

0.2

0.2

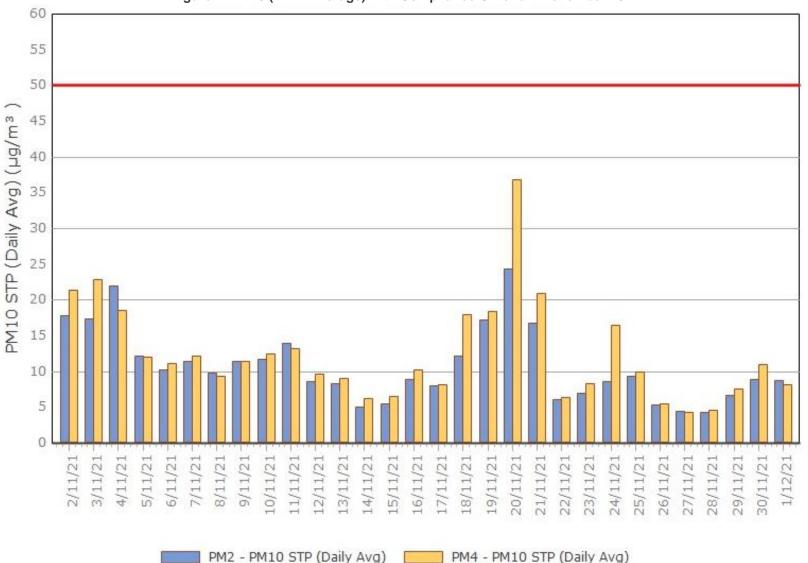


🛯 DG1 🔲 DG2 📳 DG3 🔲 DG4

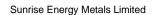
#### **Particulate Matter**

#### **Monitoring Points:**

- PM2- Northern boundary of Mining Lease 1770
- PM4- Adjacent the Accommodation Camp South West of Mining Lease 1770











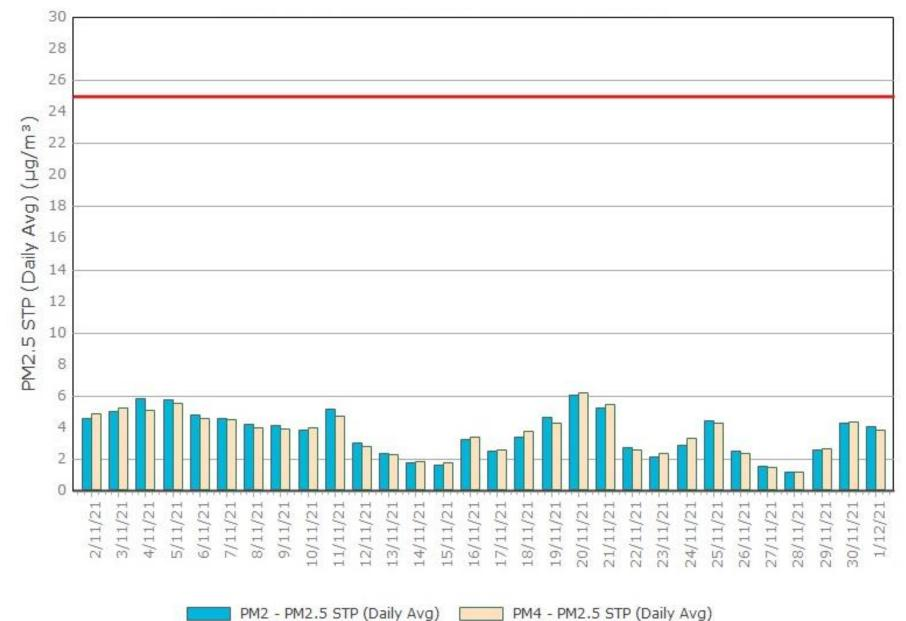


Figure 3. PM2.5 (24 hr Average) with Compliance Criteria – November 2021

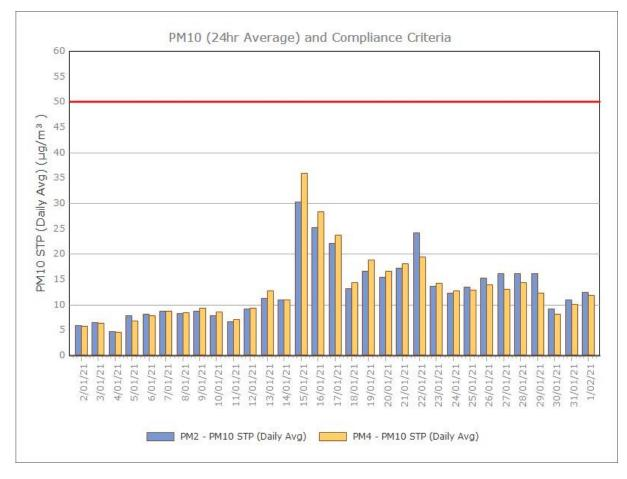
Sunrise Energy Metals Limited

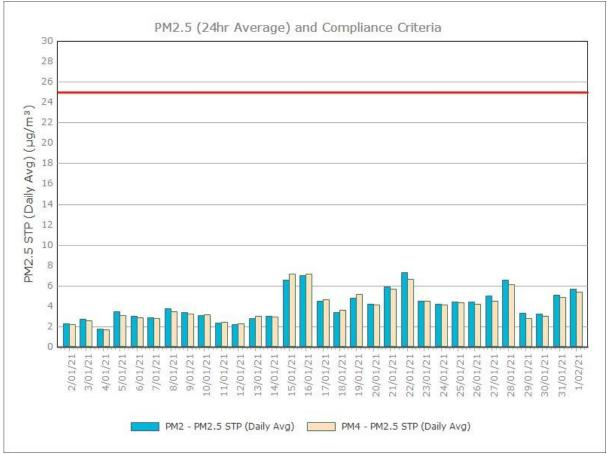
Page 3 of 14

## **APPENDIX:**

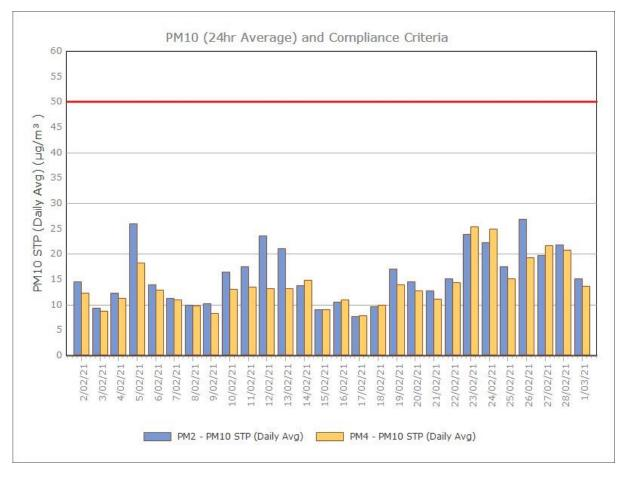
# Particulate Monitoring Monthly Monitoring Results

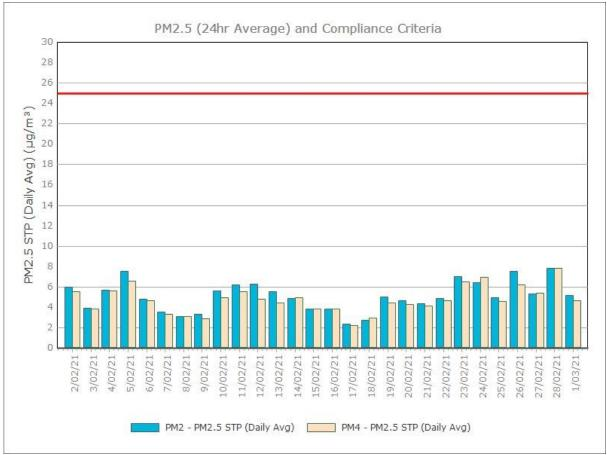
#### January 2021



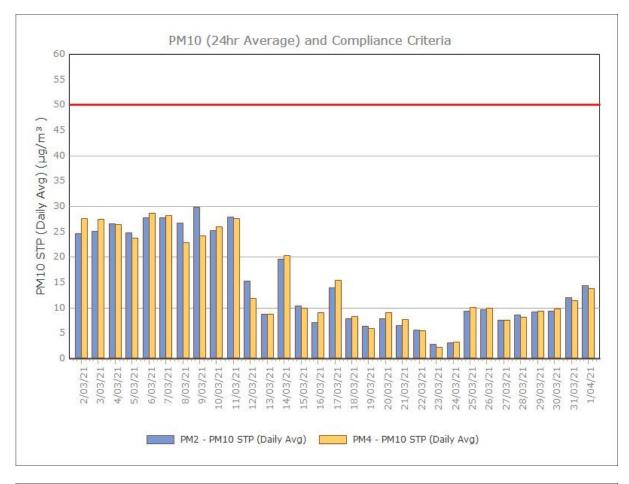


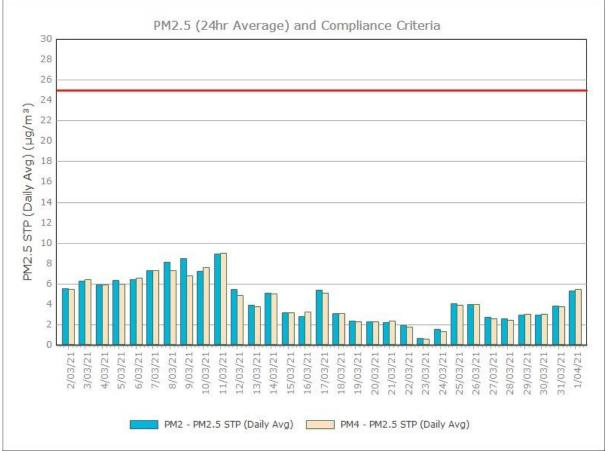
#### February 2021



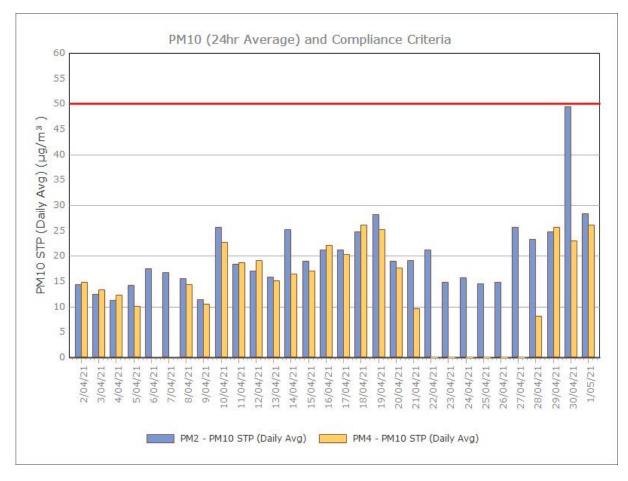


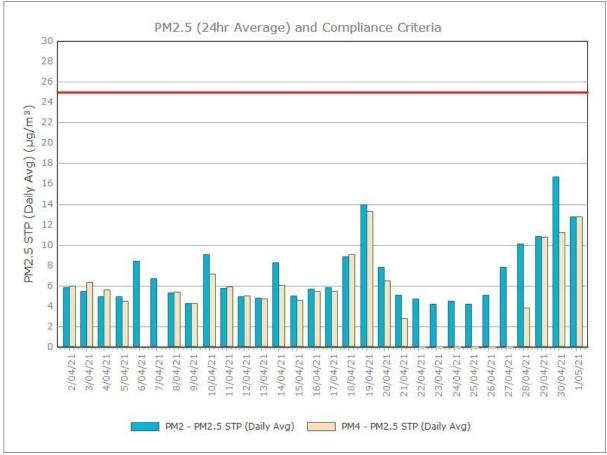
#### **March 2021**



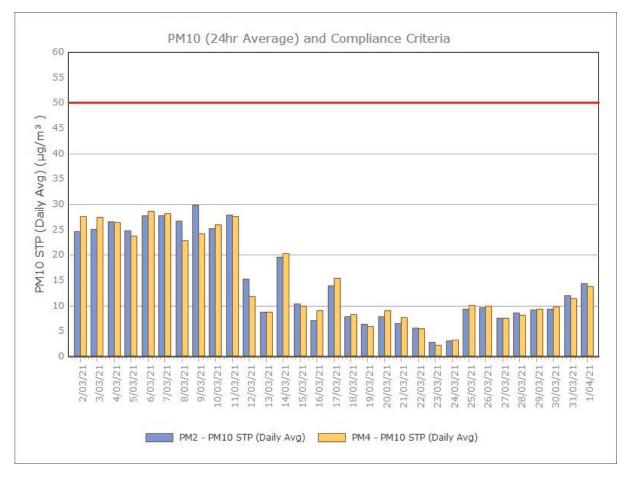


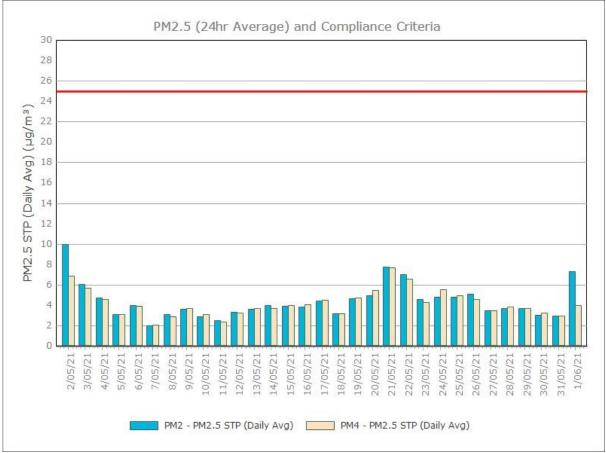
#### April 2021



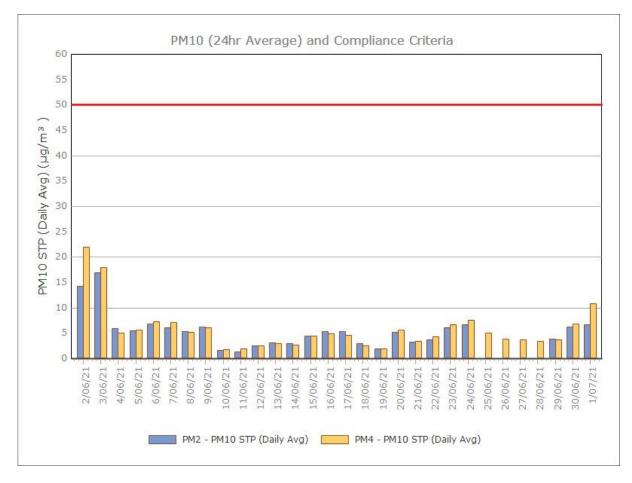


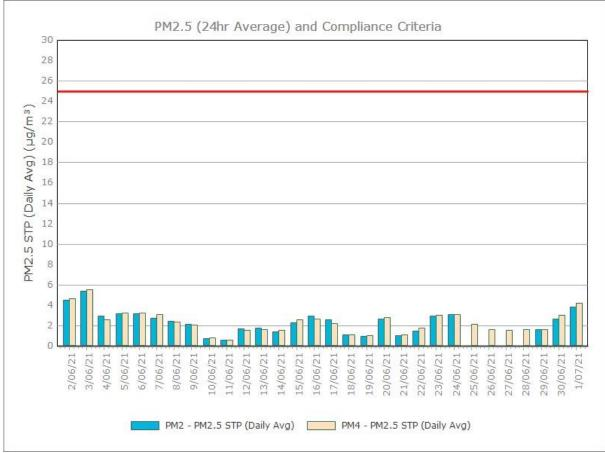
### May 2021



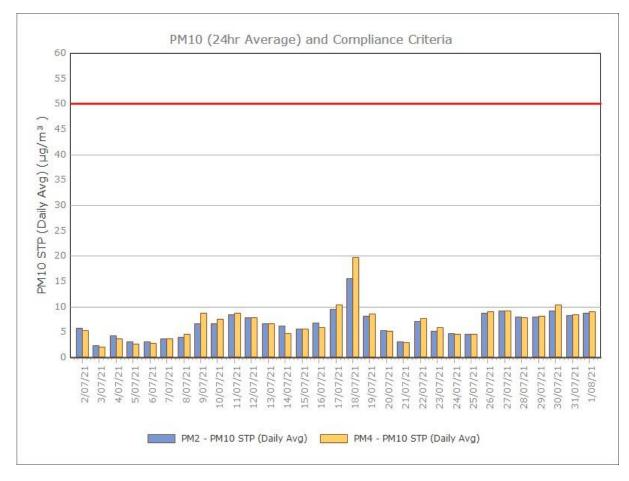


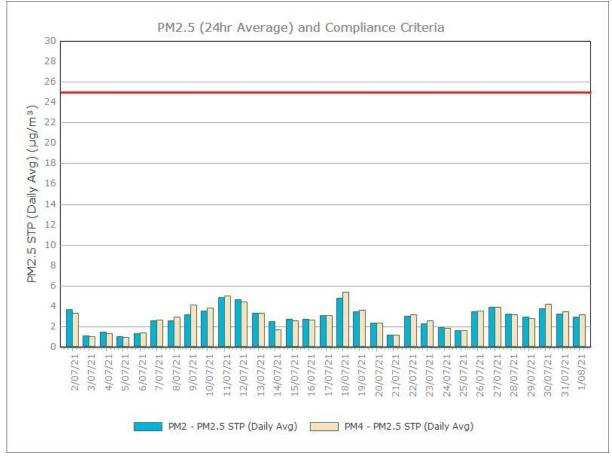
#### June 2021



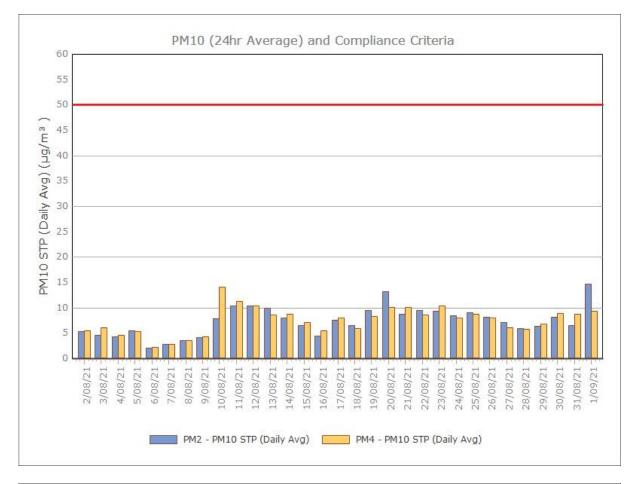


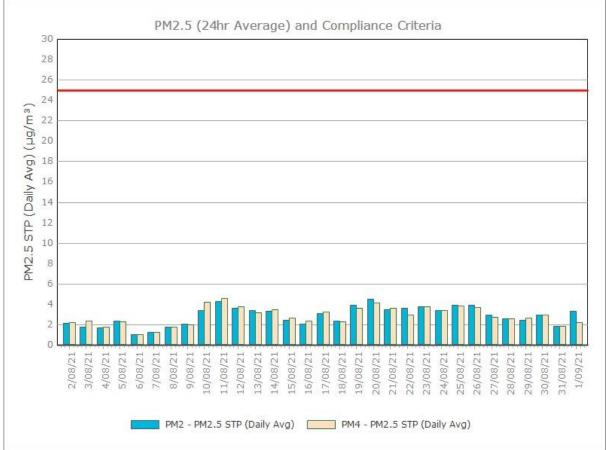
### July 2021



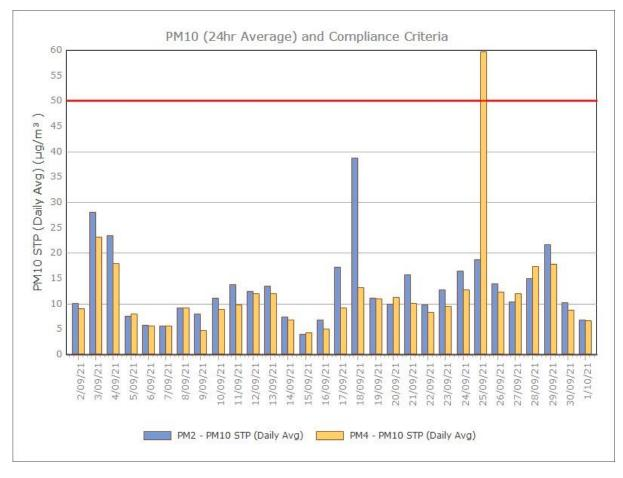


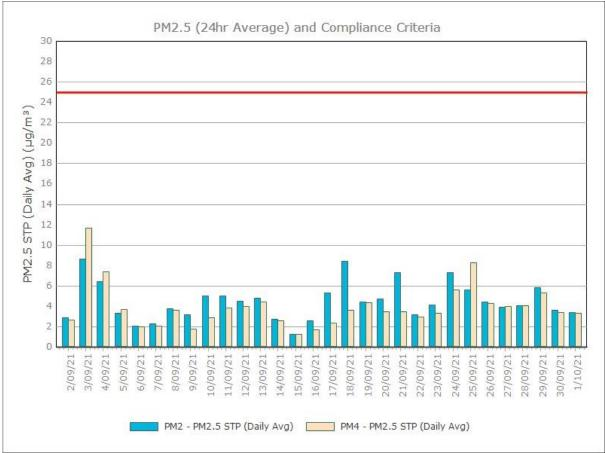
#### August 2021





#### September 2021





#### October 2021

