

2021 ENVIRONMENTAL MONITORING RESULTS

AIR QUALITY

Published Date: 26 April 2021

Premises: Sunrise Project Wilmatha Road Fifield, NSW, 2875

Environment Protection Licence #21146



1.0

1.6

0.7

Dust Deposition

Monitoring Points:

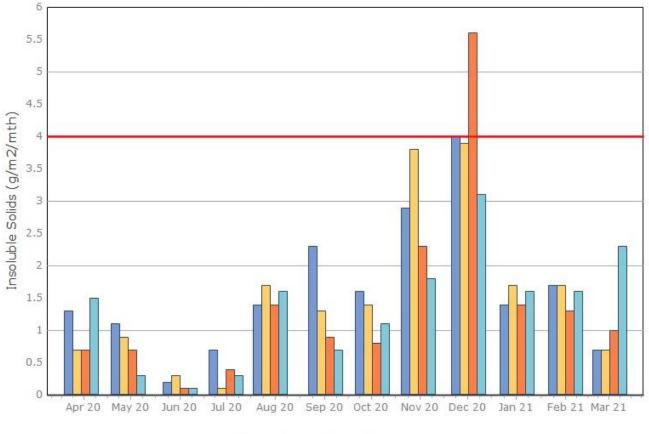
- DG1- North West Corner of Mining Lease 1770
- DG2- Northern boundary of Mining Lease 1770
- DG3- Company Owned Residence South of Mining Lease 1770
- DG4- Adjacent the Accommodation Camp South West of Mining Lease 1770

		Results		Insoluble Solids (g/m2/mth)			
Month	Sample Period	Received	Published	DG1	DG2	DG3	DG4
January	1/1/21 - 1/2/21	12/2/21	4/3/21	2.0	0.8	1.7	2.7
February	1/2/21 - 1/3/21	15/3/21	24/3/21	1.7	1.7	1.3	1.6
March	1/3/21 - 1/4/21	15/4/21	26/4/21	0.7	0.7	1.0	2.3
April							
Мау							
June							
July							
August							
September							
October							
November							
December							
Average (Mean)			1.47	1.07	1.33	2.20	
			Median	1.7	0.8	1.3	2.3
Maximum				2.0	1.7	1.7	2.7



Minimum

0.7

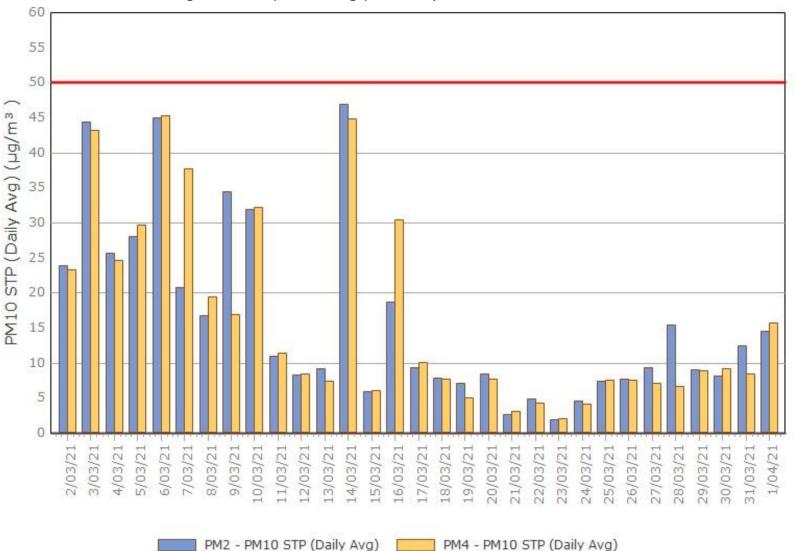


🛾 DG1 🚺 DG2 📕 DG3 🔲 DG4

Particulate Matter

Monitoring Points:

- PM2- Northern boundary of Mining Lease 1770
- PM4- Adjacent the Accommodation Camp South West of Mining Lease 1770







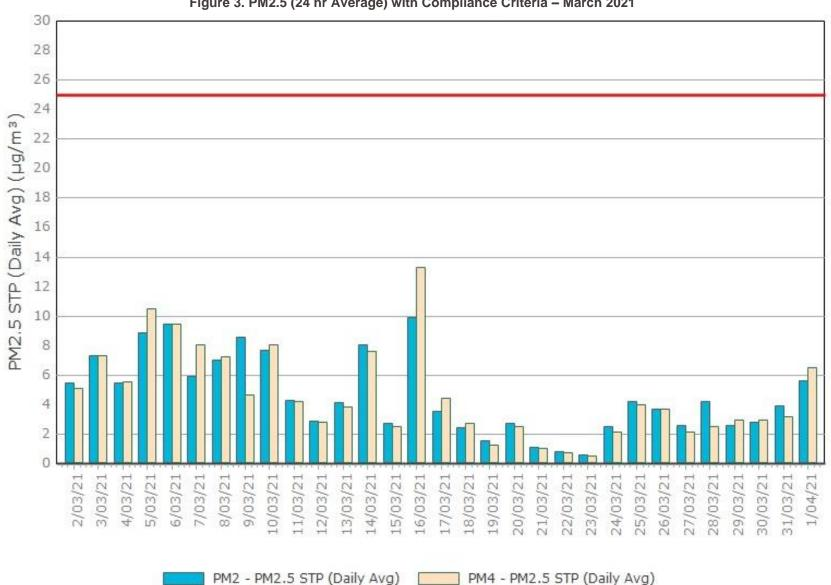


Figure 3. PM2.5 (24 hr Average) with Compliance Criteria - March 2021

